





# MINISTRY OF MAHAWELI, AGRICULTURE, IRRIGATION AND RURAL DEVELOPMENT FINANCED BY THE WORLD BANK

## CLIMATE SMART IRRIGATED AGRICULTURE PROJECT (CSIAP)

# SOCIAL SCREENING REPORT FOR THE IMPROVEMENT OF AGRICULTURE ROADS UNDER VANNERIKULAM IRRIGATION SCHEME IN AKKARAYANKULAM ASC, KILINOCHCHI DISTRICT

Submission
Deputy Project Director Office of the CSIAP
Nothern Province

 $2^{nd}$  June 2020

## Contents

Αŀ	obreviation	2
1.	Project Description	4
2.	Social Screening Checklist	20
3.I	Estimate of Specific Impacts and Information on Affected Persons	34
	Decision on Categorization, after reviewing the answers above, it is determined that toject will have:	
5.	Impact Categorization	35
6.	Submission of the Social Screening Report	36
7. Irr	Social Management Plan for Improvement of Agriculture Roads under Vanner	
8.	Activity Plan for Rehabilitation of Agriculture Road	43
Ar	nnex 01: GPS Location Map	46
Ar	nnex 02 : Social Audit Committee-Akkarayankulam ASC	53
Ar	nnex 03: Agriculture Road Lay Out	54
Ar	nnex 04: Public/ Community Consultation and Disclosure	55
Ar	nnex 05: Attendance Sheets of the participants during the meetings and discussions	56
Ar	nnex 06: Images during the meetings and discussions	57
Ar	nnex 07: FO request letter regarding Maniyakulam to Vannerikulam road	59
Ar	nnex 08: Consent letter	60

#### **Abbreviation**

ASC Agrarian Service Centre

CBO Community Based Organization

CSIAP Climate Smart Irrigated Agriculture Project

DAD Department of Agrarian Development

DSD Divisional Secretariat Divisions

FC Field Chanel

FGD Focus Group Discussion

FO Farmer Organization

FAS Funeral Aid Society

GBV Gender Based Violence

GND Grama Niladhari Division

GOSL Government of Sri Lanka

GRC Grievance Redressal Committee

HSA Hot Spot Areas

IEC Information and Education Campaign

KII Key Informant Interview

LKR Lanka Rupee

NGO Non-Governmental Organization

PG Producer Group

PMU Project Management Unit

RDS Rural Development Society

SA Social Audit

SIA Social Impact Assessment

SITHAMU Sinhala Tamil and Muslim

SMP Social Management Plan

SP Southern Province

SSR Social Screening Report

SAC Social Audit Committee

SPP Sub Project Proposal

WB World Bank

WFO Women Farmer Organization

WHF Woman Headed Family

WRDS Women Rural Development Society

IFS Inland Fishing Society

# 1. Project Description

Name of Sub	Improvement of Agriculture Roads of FC 02, FC 03, FC 04, FC 06, FC 09, FC			
project:	10 and Maniyakulam to Vannerikulam road under Vannerikulam Irrigation			
	Scheme subproject in	Scheme subproject in Kilinochchi District.		
Geographical	Name of the Village :	Vannerikulam		
coverage and	Ward :.	Akkarayankulam		
location of the	GN Division :	Vannerikulam GND(KN/01)		
Subproject	ASC Division :	Akkarayankulam		
	DS Division : 1	Karachchi		
	District :1	Kilinochchi		
	Province :1	Northern Province		
	Location Map:	ankuda		
	Manniyakulam Manniyar	Kunchchukkulam  Kn/Kunchchukulam  Gansshovidyalayam  Former School  Toachers Quarters  Thikkaikulam  Casim Pre School  Vannerikkulam  Vannerikkulam  Anai Vilunthaan  Vannerikkulam  Vannerikkulam		
Nature of the	Improvement of Agr	iculture Roads under Vannerikulam Irrigation Scheme		
sub project:	subproject in Kilinoc	hchi District.		

Size/ scale/	LKR 39.0 million
Cost of the Sub	
Project	
Project	The Department of Irrigation (Provincial), Kilinochchi will implement this
implementing	sub-project and the Provincial Deputy Project Director's Office of CSIAP
agency:	will closely coordinate with them. The farmer organization of
	Vannerikulam irrigation scheme will play a major role in the process of sub-
	project implementation. Most importantly, there will be a Social Audit
	Committee (SAC) (Annex 02) consists of members of the farmer organization
	to audit all sub-project activities to measure the progress and also to check
	whether the sub-project is moving on the correct direction to achieve its
	main and specific objectives. They will take part in training events and
	follow guidance and instructions given by the field staff of the Department
	of Irrigation, Northern Province and also help the officials of both the DPD
	office in monitoring the sub-project. Similarly, it's expected from farmers,
	in general, will support to implement the project by tolerating the
	difficulties that would be created during the construction period.
Specific	The specific objectives of the improvement of agriculture roads are to:
objective and	• promote the farmers to paddy cultivations in time to get the improved
beneficiaries	yield in the project area
of the sub-	• facilitate the farmers in Vannerikulam to transport the commodities to
project:	the farms and from the farms without any difficulties in both Maha and
	Yala seasons
	• ensure cultivation in time to get the more yield and thus to increase
	income and to improve the social status through increasing income of
	the family
	<ul> <li>reduce the cost of transportation</li> </ul>
	<ul> <li>minimize post-harvest losses at transport</li> </ul>

•	help household	activities	such	as	getting	food,	water	and	wood	by
	increasing efficie	ency of tra	nsport	t						

 reduce the maintenance cost of agriculture-related machinery and vehicle's (tractor, motorbike, land master etc, poor condition of road harm to the vehicles)

Total numbers of beneficiaries are 410 farmers including Male: 390 and Female: 20 (WHF) who directly benefited from this sub-project. The indirect beneficiaries are around 60 families who are living in the Vanneri village.

# Sub Project Descriptions:

Improvement of Agriculture Road under Vannerikulam Irrigation Scheme descriptions such as,

N	Name of the Road	Length	Type of Road
0	Time of the House	Zengen	19 pe or riouu
1.	FC-02	1280M	Gravel road
2.	FC-03	566M	Gravel road
3.	FC-04	1070M	Gravel road
4.	FC-06	1440M	Gravel road
5.	FC-09	750M	Concrete road
6.	FC-10	528M	Gravel road
7.	Maniyakulam-Vannerikulam	2100M	Gravel road
,,	road	2100111	Siaverioud

According to the SPP the project will be implemented during the period from April to November 2020.

Land	N	Name of the Road	Land	Encroachmen
Acquisition	o	Name of the Road	Acquisition	t
	1.	FC-02	No	No
	2.	FC-03	No	No
	3.	FC-04	No	No

	4. FC-06	No	No
	5. FC-09	No	No
	6. FC-10	No	No
	7. Maniyakulam-Vannerikulam road	Yes	
Subproject	FC 02 (1280M, Gravel Road)		
Justification			Electric Post  Agriculture road
			Drainage
			concrete
			Agriculture
			road

There are 57 acres of agricultural land (total 19 lands, each land is 03 acres) and 18 acres rainfed agriculture land (total 06 lands, each land is 03 acres) in FC 02.

In the filed observation and discussion with farmers, we found the agriculture road goes in between the electric post and drainage structure. The FC 02 road became a drainage path due to the heavy flood. It was very complicated to do the improvement of FC 02 road. To carry the work there are 03 options one is relocating electric post and option 02 cut the banyan tree or option 03 move the drainage concrete structure just 03 meters away from the present location. Finally, the DOI agreed to move the Irrigation concrete structure for 3 meters. These were found out from consultation meetings with farmers.

## FC 03 (566M, Gravel Road)



There are 24 acres of agricultural land (08 lands each land is 03 acres) and 11 acres of rainfed agriculture land belongs to FC 03.

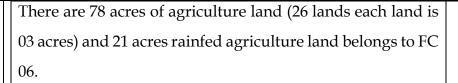
# FC 04 (1070M, Gravel Road)

There are 72 acres agriculture land (24 lands each land is 03 acres) and 09 acres rainfed agriculture land belongs to FC 02. Under this agriculture road there are 11 palmyras in the land.



FC-06 (1440M, Gravel Road)





## FC 09 (750M, Concrete Road)



63 acres of agriculture land is utilizing for agriculture activity at the present but there are 72 acres of rain-fed land which is not used for agriculture activity because of the poor condition of road farmers who are not doing agriculture activity in those lands. This is the only concrete road under these interventions.

#### FC-10 (528M, Gravel Road)



39 acres of agricultural land and 18 acres of rainfed use for the agriculture activity.

Maniyakulam-Vannerikulam road (2100M, Gravel Road)



Considering all the road segments, In the present, farmers visit their lands bypassing someone's agricultural lands. They are unable to bring the fertilizers and paddy seed by vehicles or motorbikes. They use to carry their shoulders by walk. Most of the time, they use agriculture labors to do this work and it's really costly and time-consuming. Even in the harvesting period machineries unable to go to their land, framers should wait until others finish their harvesting and then only they able to bring the harvester machineries to their field or do harvest. Buyers directly come to harvesting land and they buy the product in very low price due to access issues.

The outcome of the intervention could ensure cultivation in time to get more yield and increase income. Transport costwill effectively reduce. Post-harvest losses will be reduced sustainably. The village people will be benefited from the efficiency of household activities such as wood collection, getting water, etc. The farmer doesn't need to wait until near farmer complete the harvesting and farmer can directly carry the harvester machinery to the field. and also buyers directly come to the land and purchase the paddy at a reasonable price. This increases the income of the farmer, the more income will be saved by the farmer or else he or she will invest in another means of income such as purchase the land/lease agriculture land to expand the agriculture activity or else involve in livestock activities like cattle rearing, chicken rearing, etc. Once the income increases automatically living standards and social status will be increase. Further government officials like AI, ADO, and other staff from various organizations will visit the land to give technical advice or inputs without any transport difficulties.

General

Profile of the Community

Table 01: General Profile of the Community

GN Division And Number	Covering Villages	Total Number of Families	Total Number of Farm Families	Total Number of WH Families
Vannerikula m KN/01	Solai, 2A/C Plan Iyanarpuram Thikkayai Kunchukulam	469	410	50

	Source: - Resource profile, Divisional Secretar	riat Karachchi, Kilinochchi-2019					
Primary	In this HSA, Paddy Cultivation is the primary source of livelihood of 410						
livelihood of	families. 42 families are engaged in inland fishing and 17 families are						
the	engaged in daily labor work.						
community	Women headed families who own land mai	Vomen headed families who own land mainly involved in agriculture,					
	others working as farm labors, cattle rearing, c	hicken rearing and engage in					
	the home garden as a source of income. The I	NGOs and INGOs supported					
	the WHF for livelihood.						
Nature of the	Name of the road	Land Ownership					
land ownership for	FC-09	Department of Irrigation					
the subproject	FC-02	Department of Irrigation					
	FC-03	Department of Irrigation					
	FC-04	Department of Irrigation					
	FC-06	Department of Irrigation					
	FC-10	Department of Irrigation					
	Maniyakulam-Vannerikulam road	Department of Irrigation					
	During the community consultation meeting farmers revealed that the subproject activities causing any displacement or impact to people resettlement will not arise. These road sections	can be implemented without e living in this area. Issues of					

	enough space for widning. The 11 proposed road sections belong to the		
	Department of Irrigation of Northern Province.		
Land	Permit:7%		
ownership	Deed: 93%		
pattern of			
people in the			
area (Ex:			
squatters,			
titleholders,			
tenants)?			
Gender Issues	Following is a description of the gender issues concerning the communities		
	in the impact area of the sub-project:		
	• The sub-project will create an employment opportunity for the local		
	people, therefore male and females in this area will be benefited from this		
	project. But the limited gender diversity can be seen in construction work		
	because women's participation is limited even in unskilled work.		
	Contractors will bring all the skilled workers such as engineers, quantity		
	surveyors, technical officers, etc. from outside and only hire unskilled		
	laborers from the village, but mostly men.		
	• Male and Female unskilled workers will not receive equal payments for		
	equal work. The basic salary for a male laborer for a day is 1500 while		
	female laborers paid with 750-1000 per day.		
	• Women will have challenges such as resistance from husbands and		
	incidences of violence both at home and in the workplace. There will not		
	be any specific safety measures for female workers in the project site, they		
	may face harassment.		

• The interview with WFO member pointed out that sometimes women face		
an amount of double work burden as they still considered responsible for		
the bulk of household and family care duties.		
• For this project, only around 10 workers will be brought from outside,		
hence labour influx will be minimum. However given that outsiders		
to stay in the village until the completion of the project, there are risks of		
GBV and other risks due to worker's misconduct which may impact the		
community.		
There are 09 active CBOs in proposed project area including FO, WFO, RDS,		
WRDS, and IFS. Discussion with these CBOs representatives, they metioned		
that they can contribute this development through the Shramadana		
activities for road clearence, construction activites and offer refreshments		
for Shramadhana participants as beneficiary contribution.		
There are no ongoing development projects in the proposed area.		
Vannerikulam is one of the reservoir tanks in Northern Province which is a		
paradise for different kinds of flora and fauna. Especially migratory wild		
birds use to come to this tank on September and leaves on February and also		
local birds such Naarai (Tamil), Crain bird (English), Sembagawalainaaria		
(Tamil), Ahapaisondai (Tamil), Ahapaisondai (Tamil) and Nathai Koththi		
(Tamil) use to visit this tank. It attracts tourists to have a site visit.		



Social Impacts	Name of the	Social Impacts/ Positive Impacts
Positive	road	
Impacts	FC-09,	Could ensure cultivation in time to get the more
	FC-02	yield and thus to increase income. Cultivation and
	FC-03	application of input (fertilizer and pesticides) on
	FC-04	time can ensure the more yield. At present, farmers
	FC-06	unable to cultivate and apply the input ontime
	FC-10	because transport issues in the project area.
	Maniyakulam-	Therefore, farmers couldn't produce the expected
	Vannerikulam	yield. If the road condition is good, agricultural
	road	input available in project area and farmer can freely
		apply as requrered.
		Post-harvest losses will be short out in a sustainable
		way The delay of the harvesting is the main reason
		for the post harvesting losses. The delaying
		harvesting machineries and equipments in harvest
		time will generate paddy shattering and lodging.

Owners of the havesting machineries not willing to come project area due to road condition. The good condition of roads can ensure the machieners will be on time in the field and could reduce post-harvest losses. • The transport cost and travel time will reduce with improved road consitions. • The village people will be benefited when they have to use the improved roads for household activities such as wood collection, getting water, etc • Buyers will find it easily to directly come to the land and purchase the paddy at a reasonable price. Government officials like AI, ADO, and other staff from various organizations will also be able visit the land to give technical advice or inputs without incurring any transport difficulties. The project activities will generate employment in the areas of construction, road maintenance and cleaning. This can help farmers who are out of work during nonharvest seasons Negative Risks/impacts will only be during the construction/rehabilation phase **Impacts** of the roads. These include: For FC 02 road construction, the drainage concrete structure needs to move 03 meters away and it will cause temporary disturbance community moments. The temporary road will be constructed to mitigate the issue.

- Only 01 palmyra tree need to remove from FC-04 road construction. It can be mitigated through replanting palmyra tree in a near or surrounding location.
- During road construction, there will be some temporary disturbances or obstructions for travel to agricultural lands. However alternate paths /access routes will be made available to access agriculture lands, hence engaging in routine work won't be affected.
- Noise and dust from the construction work will disturb the farmers.
- FC 02 is the only road that is closer to community settlement (700M) so
  it will cause at least some disturbances to the community. A proper
  mitigation measure will be taken into account.
- Since the proposed locations are 1 KM away from the community and isolated from community activities, road consurtain will not reate any issues (social or health) to the community.

# Mitigation Measures

- The social issues in any infrastructure development project are common and cannot be avoided. Also, it is important to note that the majority of social issues are emerged and aggravated due to the absence of necessary precautionary measures taken by the contractor. For example, the contractor will be required to arranage alternate access routes for agriculture lands during constructions, to do water sprinkling to minimize impacts from dust and carry out noise-generating work during day time while ensuring noise pollution is kept to the minimum. Then public access to the site should be prohibited or controlled via adequate fencing and signage to avoid risk to the public.
- The project will also need to liaise with Utility providers to move/shift electricality posts. In addition, to replant any trees cut as per the stipulated environment regulations.

- The contractor will also be required to employ an environmental and social officer to address any issues that may crop up during project implementation. All contractors will be required to develop and implement a code of conduct for laborers, including procedures to establish and maintain a safe working environment. Adequate care and measures will be taken to avoid any violation of the use of labor, accidents, or disputes with local communities and other risks associated with the influx of non-local workers.
- The grievance redress mechanism will be established to allow staff to raise any complaints and provide feedback regards construction activities.
- All mitigation measures will be costed as part of the Social Impact Management Plan (SIMP) for the project and included into the Contractor's budget.

Screening/assessment questions				Description/ Details			
Project type			Low/me				
	Yes	No	dium/m				
			ajor				
			impacts				
Background			1				
1. Will the subproject/		√		All the pro	oposed int	erventions are	
intervention include new				improveme	ent not nev	v construction.	
physical construction work?							
(Attach a copy of technical							
design) and what is extent of the							
works - small, medium, large?							
2. Does the subproject/	<b>V</b>			Name of	Length	Type of	
intervention include upgrading				the		Road	
or rehabilitation of existing				Road			
physical facilities? (Attach a copy				FC-02	1280M	Gravel road	
of technical design) and what is				FC-03	566M	Gravel road	
extent of the works - small,				FC-04	1070M	Gravel road	
medium, large ?					4 4 4 0 3 5	+	
mediani, large:				FC-06	1440M	Gravel road	
meatury rarge.				FC-06 FC-09	750M	Gravel road Concrete	
incuraity large.							
mediani, large .						Concrete	
meaning large.				FC-09	750M	Concrete	
meaning large.				FC-09 FC-10	750M 528M	Concrete road Gravel road	
meaning large.				FC-09 FC-10 Maniyak	750M 528M	Concrete road Gravel road	
meaning large.				FC-09 FC-10 Maniyak ulam-	750M 528M	Concrete road Gravel road	

Project site and land acquisition and	d Live	lihood Related	Impacts	
3. Is the site chosen for this work	1	Environ	l	
free from encumbrances (Ex:		mental	Name of the	Free from
squatters, crops, trees, houses,		Low	Road	encumbrances
other structures walls etc)		Impact	FC-02	yes
,		1	FC-03	Yes
			FC-04	No
			FC-06	Yes
			FC-09	Yes
			FC-10	Yes
			Maniyakulam-	Yes
			Vannerikulam	
			road	
			Remark:	
			11 palmyras exis	t in the land.
			Discussion with	FOs, they have
			mentioned only 01 p	oalmyra tree need
			to be	removed.
4. Is the site chosen for this work	$\sqrt{}$		Yes, Department	Ü
in possession of the			Provincial (Kilinocl	•
implementing agency?			implementing agen	ncy

11. If so, are these land or			Not Applicable
structure owners willing to			
voluntarily donate the required			
land for this sub project?			
12. If the land owners are willing			Not Applicable
to donate the land, do they lose			
more than 10% of their land /			
structure in this location due to of			
donation?			
13. Are there any previous land		<b>√</b>	
acquisition where the identified			
land has already been acquired?			
14. Is the land for material	<b>V</b>		The land belongs to the Department
mobilization vehicular			of Irrigation NP, Kilinochchi is
movement, transport for the civil			available on the project site. It will be
work available within the			utilized to mobilize the vehicular
identified worksite or right way?			movement.
Project impacts			
15. Is the project/ intervention		<b>√</b>	
likely to cause any permanent			
damage to or loss of housing,			
other assets, resources use?			

16.If yes, are these damages likely				Not Applicable
to be full or partial (Ex: entire				
structure having to be				
demolished versus part of the				
structures being damaged?)				
17. Will there be loss of / damage	<b>√</b>		Environ	While improvement of FC 04
to agricultural lands, standing			mental	agriculture road 01 palyma tree need
crops, trees due to acquisition of			low	to be removed
lands, construction of facilities			impact	
etc?				
18. Will there be any permanent		<b>√</b>		
or temporary loss of income and				
livelihoods because of the civil				
works? If so for what period?				
Also, please specify whether it is				
likely to be temporary or				
permanent.				
19. Have these people/				Not Applicable
businesses who may suffer				
temporary or permanent loss of				
incomes or livelihoods been				
surveyed and identified for				
payment of any financial				
assistance?				
20. Will there be any adverse		<b>√</b>	Low	In the construction process, FOs and
impacts (inconvenience/			impact	the contractor will identify
restriction of access, damage to				alternative routes to access
properties) on the people/				agricultural lands.

communities due to construction				
related transport/ other activities			If FC 09 construction	on work the start
etc?				
eics			before September tl	nere won't be any
			issues.	
21. Will there be any impacts on				
cultural, community properties				
or facilities?				
22. Will the project cause any	<b>√</b>		There will 1	be temporary
other temporary or permanent			disturbances to ve	hicular transport
impacts? Pls describe			movements.	
Livelihoods related impacts				
23. Is there any loss of crops,	√	Low		
assets, business etc.		impact	Name of the	Loss of crops
		1	Road	Loss of crops
			FC-02	No
			FC-03	No
			FC-04	Yes
			FC-06	No
			FC-09	No
			FC-10	No
			Maniyakulam-	
			Vannerikulam	No
			road	
			01 Palymara tree 1	needs to remove
			-	griculture road
			construction.	O

24. Are there any non-titled		$\sqrt{}$		
people (squatters) who are				
living/ or doing business who				
may be partially or fully affected				
because of the civil works?				
25. Have measures been planned	<b>√</b>			Temporary impacts will be
to mitigate temporary impacts				addressed/mitigated according to
including ease of access? Give				the SIMP.
details?				
Resettlement impacts				
26. Does this project involve		<b>√</b>		
resettlement of any person? if yes,				
give details				
27. Is there any physical		$\sqrt{}$		
displacement of persons due to				
project construction?				
28. Does this project cause any		$\sqrt{}$		
temporary relocation of people				
during construction?				
29. Is there any economic		√		
displacement (possibility to move				
out, close of business/				
commercial/ livelihood activities				
of persons) during construction?				
30. Will people permanently or		$\sqrt{}$		
temporarily lose access to				
facilities, services, or natural				
resources? e.g firewood collection				
	1	l	l .	

and other rural livelihood sources			
linked to forests and government			
land			
31. Are there any vulnerable	<b>√</b>		Vulnerable people will not be
people/ groups (poorest/			negatively affected due to civil
women headed households/			work. They will get the benefits
elderly families, single parents,			directly or indirectly.
families with disable persons)			
living in the proposed locations			No of WHF: 20
or affected / benefitted by the			Women Farmers: 30
project intervention? (give the			Samurdhi beneficiaries: 109
number)			
32. Are there any indigenous		<b>√</b>	
people living in the proposed			
locations or affected/ benefitted			
by the project intervention? (give			
the number)			
Impacts from labor influx			
33. Will the project potentially	√		
involve an influx of workers to			
the project location?			
34. Will the influx be considered	<b>√</b>		The local community is Tamil
significant for the local			speaking so its recommended to hire
community?			same language speakers.
35. How many workers will be			Approximately 10 skilled workers
needed for the sub project, with			and 20 unskilled workers are needed
what skill set, and for what			for the construction work which
period?			planned to implement August to

			December 2020 for the major
			physical activity.
			(Project implementation period:
			April to November 2020)
36. Can the project hire workers	√		Discussion with FO president over
from the local workforce? And			the phone said that there are 15
what is the size and skill level of			masons and nearly 160 labors
the existing local workforce?			available for the rehabilitation work.
37. If the skill level of the local	√		The workforce is available from the
workforce does not match the			local community and the contractor
needs of the project, can they be			will bring his workforce if needed.
trained within a reasonable			
timeframe to meet project			
requirements?			
38. Will there be workers brought	1		Skilled workers need to bring from
in from outside?			outside
39.How will the workers be			They will rent a house for temporary
accommodated? Will they			use.
commute or reside on site? If so,			
what size of camp will be			
required?			
40. Based on the socio-economic,		<b>√</b>	There could also be impacts at the
cultural, religious and			community level. To address the
demographic qualities of the local			issues SAC will be strengthened and
community and the incoming			impacts will be solved through
workers, is there a possibility that			proper mechanisms.
their presence or interaction with			

the local community could create				
adverse impacts?				
41. Will the incoming workers use		√		
or create competition for these				
resources?				
42.What is the expected duration				August to December 2020
of the incoming workers'				
presence in the community? Or				
frequency and extent of contact				
between the local community and				
outsiders?				
43. Will the incoming workers be	<b>V</b>			Most probably similar.
from a similar socio economic,				
cultural, religious or				
demographic background?				
44. Given the characteristics of the			<b>√</b>	The community is Tamil speaking
local community, are there any				(100%). Therefore, the Contractor
adverse impacts that may be				will be advised to hire same
anticipated? Mention the size of				language speakers preferably to
the local population.				minimize unwanted social issues.
45.Is the project located in a	√			The identified project site is located
rural or remote area?				in a rural area.
46. Is the project located / being	√			Vannerikulam is one of the reservoir
carried out in an area that is not				tanks in Northern Province which is
usually frequented by outsiders?				a paradise for different kinds of flora
				and fauna. Especially migratory
				wild birds use to come to this tank
				on September and leaves on

			February ar	nd also loca	l birds such
			Naarai (Tan	nil), Crain bi	rd (English),
			Sembagawa	lainaaria	(Tamil),
			Ahapaisond	lai	(Tamil),
			Ahapaisond	lai (Tamil)	and Nathai
			Koththi (Tai	mil) use to vi	sit this tank.
			Thus the site	e attracts tou	ırists .
47.Are there sensitive social		√	The subpro	oject area 2	0KM away
conditions that need to be			from the co	oastal area	(Kilinochchi
considered?			town) and	1 KM a	away from
			Community	settlements	, therefore is
			minimum ii	mpact to ser	sitive social
			areas.		
Community participation					
48. Has the project received			On 20th of N	May 2020, mo	et farmers in
community consent and support?			different p	olaces to	receive the
			consent and	l support to	the project
			(Attendance	sheet and pho	tos annexed)
49. Are there any CBOs or other	$\sqrt{}$		Name of	No of	
that exist in the selected			the	No of CBOs for	Name of
locations?			GND/Co	each	the CBO
			vering	village	the CDO
			Villages	viiiage	
					FO
			Vannerik	04	WFO
			ulam	04	RDS
					WRDS

					IFS
			Thikkai	02	RDS
			Inikkai	02	WRDS
			I/11.		RDS
			Kunchuk	03	WRDS
			ulam		WFO
50. Will the project mobilize these	1		Grievance R	edressal Coı	nmittee will
CBOs for GRM/ Social Audit/ etc			be establish	ned to add	ress/resolve
activities?			issues before	e the 2 <sup>nd</sup> wee	k of June. Its
			discussed w	ith ID&CBS	
51. If CBOs are involved, do these		<b>√</b>	Capacity bu	ilding traini	ng required
organizations have prior			and need to	be trained tl	ne people.
experiences in GRM/ Social					
Audit/ etc practices?					
52. Do the CBOs identified for the	<b>V</b>				
CSIAP activities transparent and					
accountable and free from any					
form of corruption/ abuse?					
53. Will the project expect any	<b>√</b>		• The com	munity ca	n support
counterpart contribution from the			Shramada	na	activities,
beneficiary households? (if yes,			approxima	itely 160 fa	rmers from
what is the expected			FOs and	WFOs will	participate
contribution)			routinely.		
			• Tea and re	efreshments	will also be
			offered	for Sl	nramadhana
			participan	ts.	
Gender Based Violence	<u> </u>	I			

54. Is the subproject in an area of			
the district with a humanitarian		$\sqrt{}$	
or emergency situation?			
55. Undertaken consultations			During the field visits, community
with women's groups?			consultation was conducted with
	$\checkmark$		few WFO and FO members, as well
			as interviews with WFO members,
			were conducted over the phone
56. Issues related to GBV and			During the consultation meeting as
GBV-related concerns about the			well as the telephone interviews
project have arisen in the			there were no cases of GBV
community engagement			recorded. Only the work burden of
discussions?			female workers was mentioned .
57.Are military or paid security			
forces being contracted as part of			
the project? (Having military or		$\checkmark$	
paid security forces contracted as			
part of a project can increase the			
risk of GBV.)			
58.Is the project district in lowest			The poverty headcount index of
poverty quartile of			Kilinochchi district is 18.2. which is
country? (Regions in the lowest			the highest headcount index
poverty quartile of a country may	√		reported in Sri Lanka (Department
be underserved and the most			of census and statistics). The sub-
vulnerable to neglect)			project area comes under
			Kilinochchi district .
59. Is the subproject in hard-to-			
supervise areas? (Lower risk is		$\sqrt{}$	

easily accessed project areas.				
Higher risk is hard-to-supervise				
areas)				
60.Is the subproject construction			F	The minimum distance between the
near school route or other		$\sqrt{}$	5	sub-project area and Vanneri
pedestrian access that women			1	pillayar kovil is 1.5km. And the
and girls use for their daily				community is located 2km away
activities?			t	from the sub-project area.
61.Will the subproject be able to				
monitor implementation across				
the full span (both in terms of	$\sqrt{}$			
geographic spread and duration)				
of the work?				
62.Will female workers be in close			]	If female workers are hired, they
proximity to male workers with			,	would be working in close
limited supervision?		$\checkmark$		proximity, however the type of work
			1	may differ as women may mostly
				engage in unskilled work.

# 3. Estimate of Specific Impacts and Information on Affected Persons

Estimates of specific impacts	Number/ Amount/ Ha
- Private land required (Sq. m)	0
- Total number of households affected	0
- Number of individuals losing more than 10% of land area	0
- Government land required	Yes (and available)
- Number of shops affected	0
- Number of utilities affected	01 concrete drainage
	structure need to move.
- Number of workers to be brought from outsides	Approximately 10 skilled
	workers and 20 unskilled
	workers are needed for
	the construction work
- Other (trees etc.)	01 Palmyra tree need to
	remove

# 4. Decision on Categorization, after reviewing the answers above, it is determined that the sub project will have:

Decision on Categorization, after reviewing the answers above, it is determined that the					
sub project will have:					
High/ substantial impacts					
Moderate impacts					
Low/ no impacts	✓				

#### 5. Impact Categorization

#### Conclusion and Screening Decision (to be filled by the PMU)

Social impacts of the proposed sub project

- No Impacts: there is no land acquisition because these are permit lands and no loss of livelihoods if the works are completed during the dry/off-season, Social Screening Report (SSR), Social Impact Management Plan (SIMP) [required if civil works involved].
- Minor Impacts: Less than 200 individuals affected; no physical displacement; &affected
  persons lose less than 10% of their productive assets, SSR, Abbreviated Resettlement
  Action Policy (ARAP), SIMP......Temporary impacts only. SSR with SMP submitted......
- Significant Impacts: More than 200 individuals affected; cause physical displacement; affected persons lose more than 10% of productive assets, SSR, SIA, census survey, RAP with R&R assistance & income restoration measures.......

# **6.** Submission of the Social Screening Report

Screening report completed by						
Gender & Inclusion Section Prepared and	ompleted by Social Section Completed by					
A. S. Jude Nishanth	K.Kapilan					
Gender Development Officer	Social Safegu	ard Officer				
PDPD Office- NP	PDPD Office	NP				
Date - 02 June 2020	Date - 02 Jun	e 2020				
Social & Gender Section Reviewed by:	Recommeded By	Clearance Given By:				
Ms. Sharmila Shanmuganathan	Signature Dr. J. Jayawardana ESSS/ PMU/ CSIAP	Shanek Fernando  Social Development Special  The World Bank				
-	jaya.ybjn@yahoo.com					
Project Management Unit/CSIAP	Cool	Date: 09 July, 2020				
Email:  Sociologistsharmila@gmail.com  Date: 02 June 2020  Seal:  Ms. Sharmila Shanmuganathan Social Safeguard & Gender Development Officer Project Management Unit Climate Smart Irrigated Agriculture Project	Seal:  Dr. Y. B. J. N. Jayaward Environmental & Social Safeguar Project Management Unit Climate Smart Irrigated Agriculture Pr Ministry of Agriculture	d Specialist				

# 7. Social Management Plan for Improvement of Agriculture Roads under Vannerikulam Irrigation Scheme

Social Impact Mitigation Plan for the Improvement of Agriculture Roads under Vannerikulam Irrigation Scheme

Irrigation Sche	<del>,</del>			
Issues/	Mitigation Measures	Institutional		Mitigation
Impacts and		Responsibili	ty	Cost
risks		Implementa	Supervisio	
		tion	n/	
			Monitorin	
			g	
General (for	• A GRM will be established to	Social/Envi	PMU	Included in
all types of	receive and resolve	ronment		sub project's
risks, issues	complaints/grievances related to	safeguard		safeguards
and	disturbances caused by	officer -		budget.
disturbances)	construction including GBV			
	related issues.			
	Awareness will be created on the			
	GRM among community and will			
	publicly display the contact details			
	to report grievances in community			
	hall, GN office, etc.			
	Awareness will be created among			
	community on risks/issues			
	including GBV issues due to			
	labour influx arising from			
	construction activities and			

	safety/mitigation measures that			
	will be in place.			
Impacts to	• Contractor to engage with utility	Contractor	Social/En	Included in
Utilities and	companies to make arrangments to		vironment	construction
Trees	shift/move electricity posts.		safeguard	cost.
	Necessary payments to be made to		officer -	
	the utility companies to relocate			
	the electricity posts.			
	• Follow appropriate enovironment			
	guidelines/procedures when			
	cutting down or movieng trees -			
	please refer to Environment			
	Management Plan (EMP) Plan			
	prepared for this subproject.			
Disturbances		Contractor	Social/En	Included in
due to heavy	• An officer will be appointed to		vironment	construction
machinery	implement & monitor		safeguard	cost.
movement &	social/environment safeguards		officer -	
temporary	mitigations measures during			
use of land for	construction.			
material				
storage and	• Contractor will identify and			
parking.	arrange alternate routes/paths for			
	farmers/communities to access			

their lands. This will be o	منت ممدماه			
consultation with	the			
communities.				
Community will be inform	med of			
construction activities/sc	hedule,			
and mitigation measures the	hat will			
be in place.				
Consultation with commun	nity will			
be conducted to identify la	and for			
material storage, camp	setup,			
equipment parking and ro	outes to			
transport material that	cause			
minimum disturbances	s to			
community.				
If there are damages caused	to local			
roads and other utilities	during			
construction, contractor	shall			
attend to the repairs/recti	fication			
of the damages.				
Caratanatian D ( 1 ) 11 1 .	. 11 1	Cantuartan	C: -1/E	T., .1., .1., .1., .1.,
Construction • Dust barriers will be in		Contractor	Social/En	Included in
	ruction.		vironment	construction
disturbances Water sprinkling will be o			safeguard	cost.
from noise & minimize impacts from dus			officer -	
dust etc. masks to be provided				
laborers for the use at re	equired			

	times.			
	• The construction will be carried			
	out in a manner to minimize noise			
	pollution. The construction works			
	with heavy sound should will be			
	timed to avoid office working time			
	period.			
Labour Influx	• Local labour will be hired where	Contractor	Social/En	Included in
related issues	possible - Contractor will give		vironment	construction
(e.g. GBV)	priority to women when hiring.		safeguard	cost.
			officer -	
	Worker Code of Conduct will be			
	included as part of the			
	employment contract - this should			
	define workers' commitment in			
	attitudes and behaviour to			
	preventing, combating and			
	responding GBV.			
	Contractors will implement robust			
	measures to prevent sexual			
	harassment/GBV including			
	training of workforce and			
	sanctions for non-compliance (e.g.			
	termination).			

Public/	Contactors, CBOs and community	Contractor	Social/En	Included in
occupational	will received awareness on health		vironment	construction
safety	and safety measures in relation to		safeguard	cost.
Hazards, and	COVID19. Standard COVID 19		officer -	
on impacts on	Health & Safety guidelines will be			
environment.	translated to local languages and			
	shared with both CBOs,			
	cocontractors and comunities.			
	Other precautionary measures			
	such as handwashing stations will			
	be established, use of protective			
	gear will be ensured including			
	other measures. etc. to safeguard			
	workers and communities			
	membersfrom COVID19 - please			
	refer to Environment Management			
	Plan (EMP) Plan prepared for this			
	subproject.			
	• Public access to the site will be			
	prohibited or controlled via			
	adequate fencing and signage in			
	order to avoid risk to the public.			
	Contractors shall take precautions			
	to minimize mosquito breeding,			
	where the pit fills with water.			

• Environment Management Plan	
will provide more details regards	
measures to prevent/mitigate	
impacts to the environment	
including pollution, deforestation,	
soil erosion and management of	
solid waste.	

# 8. Activity Plan for Rehabilitation of Agriculture Road

Activities	Ye	ear 2	202	0																				
	Ja	n-Fe	eb		M	ar-	Ap	r	M	lay-	Ju	n	Ju	1-A	ug		Se	p-(	Oct		N	ov-	De	c
Sub Project																								
Proposal																								
preparation																								
Preparation of																								
technical design																								
and BOQ																								
Data collection																								
for screening																								
check list and																								
report																								
Preparation of																								
SSR and SIMP																								
Submission to																								
PMU																								
Review and																								
recommend the																								
SSR to forward																								
to the WB																								
Review and																								
recommend the																								
SSR to forward																								
to the WB																								
Receive the																								
clearance from																								
the WB																								
	Sub       Project         Preparation       of         technical design         and BOQ         Data collection         for screening         check list and         report         SSR and SIMP         Submission of         Submission of	Sub Project Proposal preparation of technical design and BOQ Data collection for screening check list and report Preparation of SSR and SIMP Submission to PMU Review and recommend the SSR to forward to the WB Review and recommend the SSR to forward to the WB Receive the clearance from I and I	Sub Project Proposal preparation of technical design and BOQ Data collection for screening check list and report Preparation of SSR and SIMP Submission to PMU Review and recommend the SSR to forward to the WB Review and recommend the SSR to forward to the WB Receive the SSR to forward to the WB Receive the Clearance from I I I I I I I I I I I I I I I I I I I	Sub Project Proposal preparation of technical design and BOQ Data collection for screening check list and report Preparation of SSR and SIMP Submission to PMU Review and recommend the SSR to forward to the WB Review and recommend the SSR to forward to the WB Receive the clearance from I I I I I I I I I I I I I I I I I I I	Sub Project Proposal preparation of technical design and BOQ Data collection for screening check list and report Preparation of SSR and SIMP Submission to PMU Review and recommend the SSR to forward to the WB Receive the clearance from I I I I I I I I I I I I I I I I I I I	Sub Project Proposal preparation of technical design and BOQ Data collection for screening check list and report Preparation of SSR and SIMP Submission to PMU Review and recommend the SSR to forward to the WB Review and recommend the SSR to forward to the WB Receive the clearance from In Interest In	Sub Project Proposal preparation of technical design and BOQ Data collection for screening check list and report Preparation of SSR and SIMP Submission to PMU Review and recommend the SSR to forward to the WB Receive and recommend the SSR to forward to the WB Receive the clearance from Interest Inte	Sub Project Proposal preparation of technical design and BOQ Data collection for screening check list and report Preparation of SSR and SIMP Submission to PMU Review and recommend the SSR to forward to the WB Review and recommend the SSR to forward to the WB Receive the clearance from Interest Inter	Sub Project Proposal preparation of technical design and BOQ  Data collection for screening check list and report  Preparation of SSR and SIMP  Submission to PMU  Review and recommend the SSR to forward to the WB  Receive the clearance from	Sub Project Proposal preparation of technical design and BOQ Data collection for screening check list and report Preparation to PMU Review and recommend the SSR to forward to the WB Receive the clearance from Interest of the Collection of the Col	Sub Project Proposal preparation of technical design and BOQ  Data collection for screening check list and report Preparation of SSR and SIMP  Submission to PMU  Review and recommend the SSR to forward to the WB  Receive the clearance from IProposal preparation of IPROPOSAL PROPOSAL PROPOSA	Sub Project Proposal preparation of technical design and BOQ  Data collection for screening check list and report  Preparation of SSR and SIMP  Submission to PMU  Review and recommend the SSR to forward to the WB  Receive the clearance from  Sub Project	Sub Project Proposal preparation of technical design and BOQ  Data collection for screening check list and report  Preparation of SSR and SIMP  Submission to PMU  Review and recommend the SSR to forward to the WB  Receive the clearance from	Sub Project Proposal preparation  Preparation of technical design and BOQ  Data collection for screening check list and report  Preparation of SSR and SIMP  Submission to PMU  Review and recommend the SSR to forward to the WB  Receive the clearance from	Sub Project Proposal preparation of technical design and BOQ  Data collection for screening check list and report  Preparation of SSR and SIMP  Submission to PMU  Review and recommend the SSR to forward to the WB  Receive the clearance from	Sub Project Proposal preparation  Preparation of technical design and BOQ  Data collection for screening check list and report  Preparation of SSR and SIMP  Submission to PMU  Review and recommend the SSR to forward to the WB  Receive the Clearance from  Receive the Clearance from  Sub Project  Mar-Apr  May-Jun  Bay-Jun  Jul-Aug  Sub, In Jul-Au	Sub Project Proposal preparation  Preparation of technical design and BOQ  Data collection for screening check list and report  Preparation of SSR and SIMP  Submission to PMU  Review and recommend the SSR to forward to the WB  Review and recommend the SSR to forward to the WB  Receive the clearance from	Sub Project Proposal preparation of technical design and BOQ  Data collection for screening check list and report  Preparation of SSR and SIMP  Submission to PMU  Review and recommend the SSR to forward to the WB  Review and recommend the SSR to forward to the WB  Receive the clearance from	Sub Project Proposal preparation  Preparation of technical design and BOQ  Data collection for screening check list and report  Preparation to PMU  Review and recommend the SSR to forward to the WB  Review and recommend the SSR to forward to the WB  Receive the clearance from	Sub Project Proposal preparation  Preparation of technical design and BOQ  Data collection for screening check list and report  Preparation of SSR and SIMP  Submission to PMU  Review and recommend the SSR to forward to the WB  Review and recommend the SSR to forward to the WB  Receive the clearance from	Sub Project Proposal preparation  Preparation of technical design and BOQ  Data collection for screening check list and report  Preparation of SSR and SIMP  Submission to PMU  Review and recommend the SSR to forward to the WB  Review and recommend the SSR to forward to the WB  Receive the clearance from	Sub Project Proposal preparation of technical design and BOQ  Data collection for screening check list and report  Preparation of SSR and SIMP  Submission to PMU  Review and recommend the SSR to forward to the WB  Review and recommend the SSR to forward to the WB  Receive the clearance from	Sub Project Proposal preparation  Preparation of technical design and BOQ  Data collection for screening check list and report  Preparation of SSR and SIMP  Submission to PMU  Review and recommend the SSR to forward to the WB  Review and recommend the SSR to forward to the WB  Receive the clearance from	Sub Project Proposal preparation  Preparation of technical design and BOQ  Data collection for screening check list and report  Preparation of SSR and SIMP  Submission to PMU  Review and recommend the SSR to forward to the WB  Review and recommend the SSR to forward to the WB  Receive the clearance from

09	Tender calling										
	procedure										
10	Cleaning and										
	forming the										
	roadway										
11	Construction of										
	culverts										
12	Formation of										
	earthen sub -										
	base										
13	Formation of										
	Gravel wearing										
	surface										
14	Formation of										
	Concrete										
	wearing surface										
15	Supervision &										
	Monitoring										
16	Training and										
	skills										
	development,										
	formation of										
	groups under										
	CSIAP										
17	Completion of										
	construction										
	work										

Hand over Civil												
work												

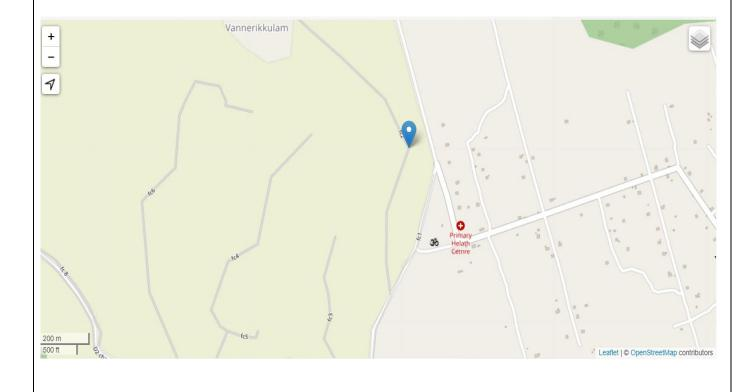
# **Annex 01: GPS Location Map**

# FC 02 Gravel Road

Latitude: 9.3135589 N

Longitude: 80.2333903 E

Elevation: 09 M

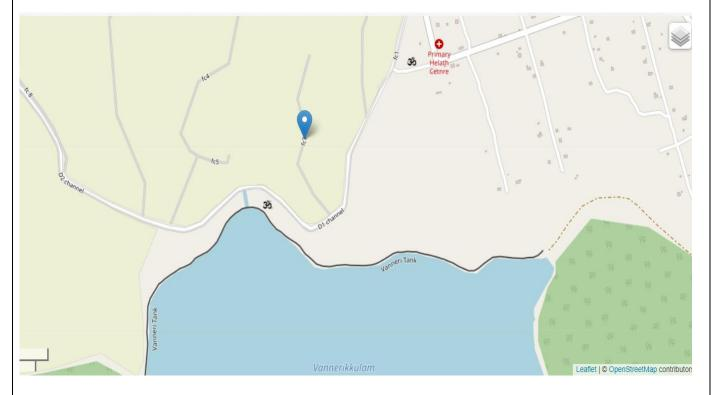


# FC 03 Gravel Road

Latitude: 9.3083287 N

Longitude: 80.2305794 E

Elevation: 10 M

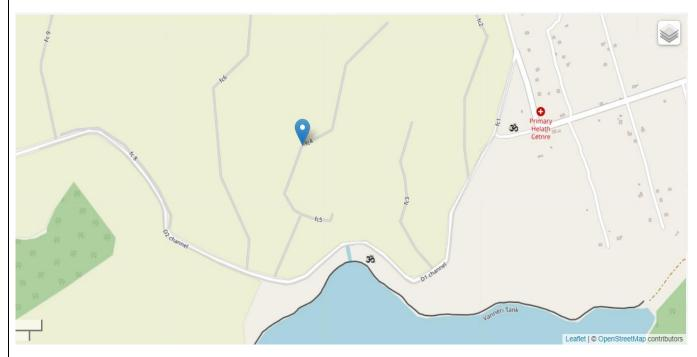


# FC 04 Gravel Road

Latitude: 9.3100439 N

Longitude: 80.2268994 E

Elevation: 10 M

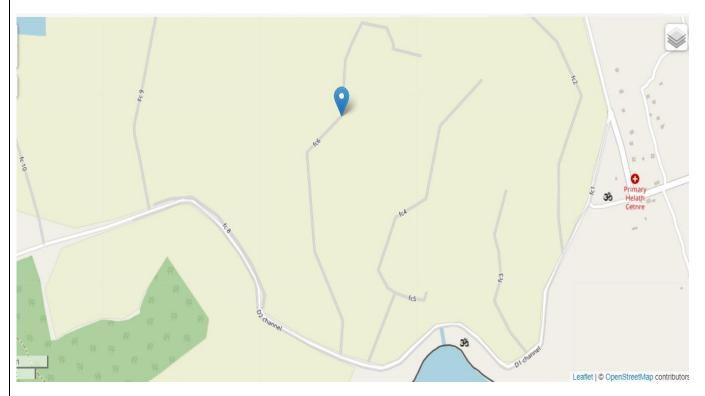


# FC 06 Gravel Road

Latitude: 9.312966 N

Longitude: 80.2250004 E

Elevation: 10 M

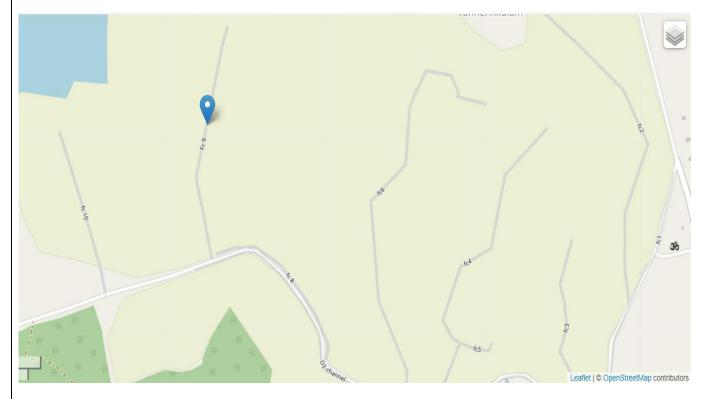


# FC-09 Concrete Road

Latitude: 9.3141094 N

Longitude: 80.2181232 E

Elevation: 11 M



# FC-10 Gravel Road Latitude: 9.183679 N Longitude: 80.130587 E

Elevation: 11 M



# Maniyakulam-Vannerikulam road

Latitude: 9.182752 N

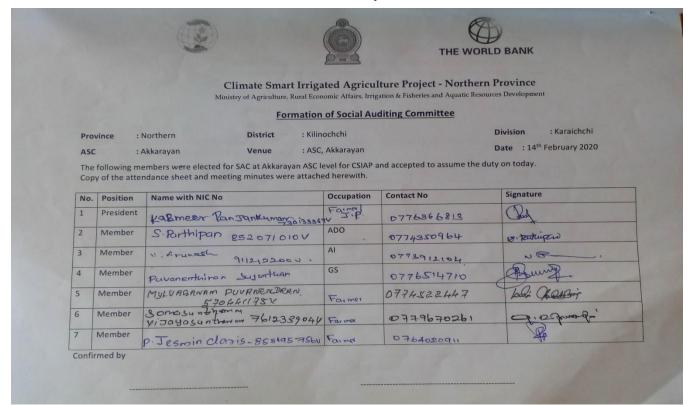
Longitude: 80.134923 E

Elevation: 11 M

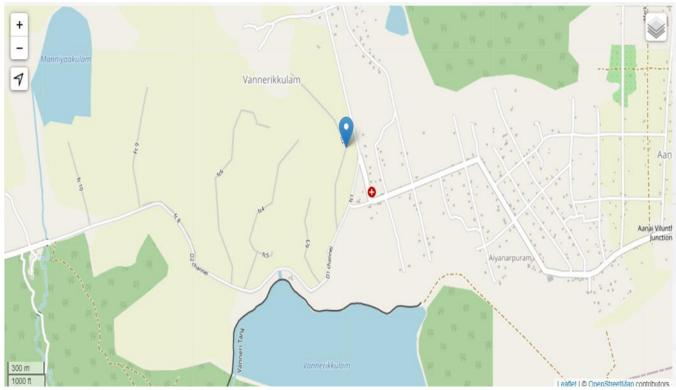
### Manniyakulam to Vannerikulam Road

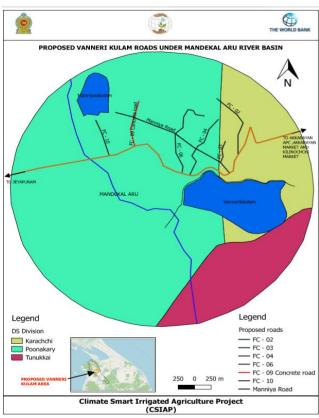


Annex 02: Social Audit Committee-Akkarayankulam ASC



Annex 03: Agriculture Road Lay Out





Annex 04: Public/ Community Consultation and Disclosure

Public /	Consultation	Date	Number of	Details/Issues raised
Community	method		participants	
consultation			(Male,	
conducted			Female)	
Location/ Venue				
Vannerikulam	Discussion	20.05.2020	10 (M: 08,	Community
			F:02)	consultation meeting
				was organized to
				receive concerns of
				people regarding the
				project activities.
				During the meeting,
				matters related to
				community
				contribution, consent
				and support was also
				discussed.

Annex 05: Attendance Sheets of the participants during the meetings and discussions

The World Bank, kulan Inigalin Elonce	ST-5W ST-5W
t (CSIAP), Northern Province.  Of Participations  Of Participations  Wenue: Manerituden-near to prapised toad of	0775047738 0773267046 07774584406 07774584406 0777308111 0777308111 0777308111 0777428236
ect (CSIAP), ree-of-Particit Triprocure: Manne	8 7 2 7 3 2 3 3 3 3 3 3 3 3 3 3 3 3 3 3 3
Climate Smart Irrigated Agriculture Project (CSIAP), Northern Province.  IEC Campaign / PRA-Attendance of Participations  Community Concert and Expert for Timprocoment of Agriculture pands, Voronikulan Ingelin Elemnations  Venue: Vanne: Vanner to prapticed to the prapticed to t	Ber 28 · Berring gold Ber 24 acritica gold Ber 20 swams yoù acotaland Ber 20 swams yoù acotaland Bestan ver na garen)
Climate	8) 8 - Investing 8) 8 - Investigation of Daylor box + H & 2 Les Control of A & Substant of A &

Annex 06: Images during the meetings and discussions

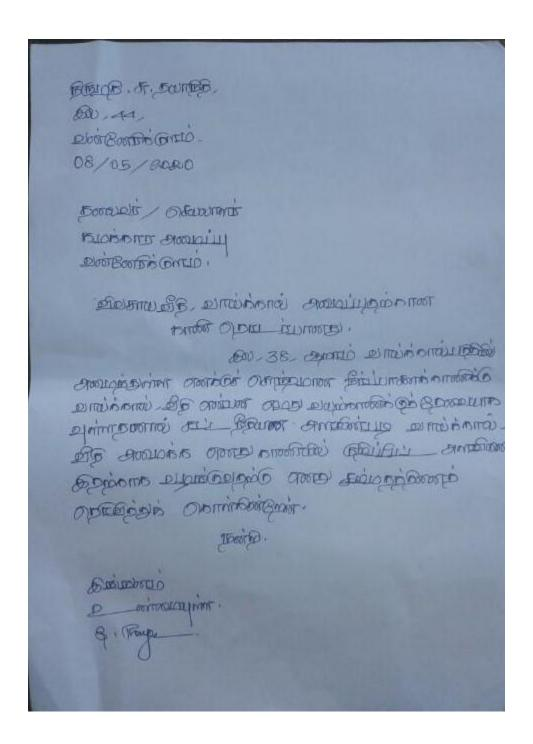




Annex 07: FO request letter regarding Maniyakulam to Vannerikulam road

sei for gifterenis kortony i de	வன்னேரிக்குளம் கமக்காரர் அமை වන්නේරිකුළම ගොවි සංවිධාන Vannerikkulam Farmar's Organizat பூவ்வு அவை - DI/24/718/FO/01 Vannerik සම්බුණුණ ා 19.64.2004 Killnoche	ion
to d) Beeting	eng: Child	05 ANG
தொ.பே.இல்		
Grusonent Ggar Gu geo	Doldre Send Hoogare y Osting of Common Sur Send Send Send Send Send Send Send Send	125 100 100 100 100 100 100 100 100 100 10
4	Fire Some in Die styn Dygg ung Balante	(C)
e McDonni duningsment den Galdier		

#### Annex 08: Consent letter



### **Annex 09: Further Details**

### **Ethnicity details**

Name of GND	GND. No	Tamil	Islam	Sinhala	Total
Name of GND	GND. NO	(Fam.)	(Fam.)	(Fam.)	
Vannerikulam	KN/01	469	0	0	469

Source: - Resource profile, Divisional Secretariat Karachchi, Kilinochchi-2019

### Population by Religion

Name of GND	GND. No	Buddhist (Fam.)	Hindu (Fam.)	Christians (Fam.)	Islam (Fam.)	Total
Vannerikulam	KN/01	0	397	72	0	469

Source: - Resource profile, Divisional Secretariat Karachchi, Kilinochchi-2019

### Name of CBOs and Contact Details

Name of CBO (FO, WFO, RDS, WRDS)	Number of Members	Contact Details of President, Secretary and Treasure
Vannerikulam Farmers Organization	484	President: S. Vijayasundaram-0779670261 Secretary: P. Rajasingan-0770632746 Treasurer. Sivakumar-0770409933 Source FO President
Vannerikulam Women Farmers Organization	30	President: P. Mallika-0776920381 Secretary: T.Vijayaladshmi Treasurer: T.Thulasika

		Source WFO President
Vannerikulam Rural Development Society	350	President: Rasalingam-0770632746 Secretary: T. Navaneethan-0772004395 Treasurer: K. Surenthiran-0773652447 Source RDS President
Vannerikulam Women Rural Development Society	120	President: E. Santhanaladshmi-0779664202 Secretary: T. Thanushiya-0772425822 Treasurer: P. Malika-0776920381 Source WRDS President
Thikkai Women Rural Development Society	55	President: V. Vasanthavenni-0775034367 Secretary: V. Kayaththiri-0764799371 Treasurer: Kamalathevi-0774286236 Source WRDS President
Thikkai Rural Development Society	60	President: V. Jerad-0765421724 Secretary: T. Suban-0765421724 Treasurer: K. Kunarasa-0778901556 Source RDS President
Kunchukulam Rural Development Society	64	President: S. Mageshwaran-0771619652 Secretary: S. Nadarasa-0777582347 Treasurer: E. Kesawan-0778668686 Source RDS President
Kunchukulam Women Rural Development Society	120	President: T. Vinotha-0777389065  Secretary: A. Thavamani-0773198612  Treasurer: T. Piratheepa-0772928433  Source WRDS President

		President: T.Mathiwathani-
Kunchukulam Women	30	Secretary: E.Santhanaladshmi-
		Treasurer: S. Kamaladevi-0774286236
Farmers Organization		Source WRDS President
Vannerikulam Inland Fishing Society		President: S. Thevanantham-076686475
	55	Secretary: M. Sivakumar-0770409933
		Treasurer: T. Kanagasabai-0770632746
		Source President

### **Social Institutions**

No	Institution	Remarks
01	Market	Vaneerikulam Common Market
02	Post office	Vannerikulam Sub Post Office
03	Health Centres	Vannerikulam Regional Health Centre (Marunthagam)
04	Government	TO office and Quatres -Irrigation department
04	Department	TO office and Quatres -Irrigation department
		• Temples – 12
05	Worship Places	• Church-01
		Non-RC Churches-02
06	Schools	Vannerikulam Maha Vidyalayam
06	Schools	Iyanarpuram Government Tamil Mixed School
		Kalainvani
07	Pre-school	Thuyamariyal
		• Solai

Name of the GND/Cov ering Villages	No of CBOs for each villag e	Name of the CBO	Num ber of Mem bers	Functio n/ Not function	Activities mainly involved
					Procurement and distribution of
					agricultural inputs
Vanneriku					Efficient water management
lam	04	FO	484	Function	Adoption of innovative cultivation
iani					methods for greater productivity
					Develop marketing skills
					Solve farmer conflicts
					• Support and enhance women to involve
					agriculture activity and improve the
					economic, social, health and education
					status of the family members
					Assist input supply and facilitate
					marketing and microcredit loans
		WFO	30	Function	• Introduce and enhance saving habit
					among WFOs
					• Working as small groups to make women
					farmers more independent especially in
					the economical aspect
					• Improve home garden and support young
					farmers (girls) into agriculture activity

				Use organic fertilizer for home garden
				and change food pattern of families to
				increase the health condition of the family
				Encourage member actively participated
				in rural development processes
				Monitoring and reviewing income-
				generating activities carried out by
				members
				Organize vocational training programmes
	RDS	350	Function	to improve the skills of members
	KD5	330	Function	Providing leadership and other relevant
				training programmes for society members
				Facilitate micro financing
				Coordinate Gov Institution and other
				organizations to improve small &
				medium community infrastructure
				facilities

		WRDS	120	Function	<ul> <li>Increase women empowerment and their participation in rural development activities</li> <li>Monitoring and reviewing incomegenerating activities carried out by members</li> <li>Providing leadership and other relevant training programmes for society members</li> <li>Facilitate micro financing</li> <li>Encouraged women participation on entrepreneurship</li> <li>Raise voice against GBV, DV, Sexual harassment, etc and advocate in relevant intuitions or stakeholders</li> </ul>
		IFS	52		<ul> <li>Increase fish production</li> <li>Uplift of a poor fisherman in the society</li> <li>Provide micro-credit loans</li> <li>Improve the standard and quality of fishermen and community</li> </ul>
Thikkai	02	WRDS	55		<ul> <li>Increase women empowerment and their participation in rural development activities</li> <li>Monitoring and reviewing income generating activities carry out by members</li> <li>Providing leadership and other relevant training programmes for society members</li> </ul>

				Facilitate micro financing
				• Encouraged women participation on
				entrepreneurship
				• Raise voice against GBV, DV, Sexual
				harassment etc and advocate in relevant
				intuitions or stakeholders
				Encourage member actively participated
				in rural development processes
				<ul> <li>Monitoring and reviewing income-</li> </ul>
				generating activities carried out by
				members
				Organize vocational training programmes
				to improve the skills of members
		RDS	60	Providing leadership and other relevant
				training programmes for society
				members
				Facilitate micro financing
				Coordinate Gov Institution and other
				organizations to improve small &
				medium community infrastructure
				facilities
				•Encourage member actively participated
Kunchuku				in rural development processes
	03	RDS	64	Monitoring and reviewing income
lam				generating activities carry out by

				Organize vocational training
				programmes to improve skills of
				members
				<ul> <li>Providing leadership and other relevant</li> </ul>
				training programmes for society
				members
				Facilitate micro financing
				Coordinate Gov Institution and other
				organizations to improve small &
				medium community infrastructure
				facilities
				• Increase women empowerment and their
				participation in rural development
				activities
				Monitoring and reviewing income-
				generating activities carried out by
				members
	MDDC	120	120	Providing leadership and other relevant
	WRDS	120		training programmes for society members
				• Facilitate micro financing
				• Encouraged women participation in
				entrepreneurship
				• Raise voice against GBV, DV, Sexual
				harassment, etc and advocate in relevant
				intuitions or stakeholders
	11770	20		• Support and enhance women to involve
	WFO	30		agriculture activity and improve

	ı	1	1	
				economic, social, health and education
				status of the family members
				<ul> <li>Assist input supply and facilitate</li> </ul>
				marketing and micro credit loans
				• Introduce and enhance saving habit
				among WFOs
				• Working as small groups to make women
				farmers more independent especially in
				economical aspect
				• Improve home garden and support young
				farmers (girls) into agriculture activity
				Use organic fertilizer for home garden
				and change food pattern of families to
				increase health condition of the family